Remote Sensing activities in PPS Arctic

Gareth Rees

Scott Polar Research Institute

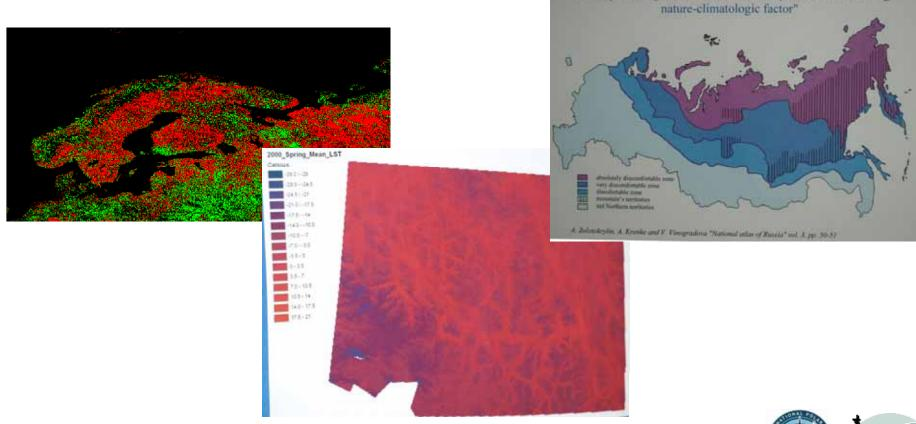
University of Cambridge





Global scale

- treeline configuration and location (Dolan & Rees) algorithm development
- use of land surface temperature data (Williamson et al) alg development
- use of derived products such as NDVI for landscape generalisation (Vinogradova)







The map "Zoning of the Northern territory of Russia according

Site-level

- Remote Sensing analyses, including historical aerial photographs, are providing evidence for treeline advance/retreat/stasis in various locations
- altitudinal advance in places on Kola Peninsula, ca 30 m/50 years (Mikheeva et al).
- Similar results from Norway-Sweden border area, ca 30 m advance in 30 years (Tømmervik et al)
- and from Yukon? (Danby)
- latitudinal advance ≈ 500 m in 35 years on Norway-Russia border area (Tømmervik et al)
- some evidence for densification, since 1985, on latitudinal site on Kola Peninsula but spatially variable (Kravtsova & Loshkareva)
- snowcover monitoring, Yukon (Hik)





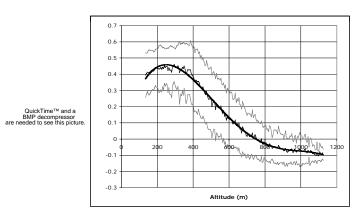
• local human impact dominates in some areas (Shipigina & Rees)


QuickTime™ and a BMP decompressor are needed to see this picture.





 Vegetation hotspot through NDVI anomaly detection (models NDVI on basis of environmental variables; identifies spatially coherent negative deviations)










• algorithm development for forest structural parameters from sub-metre imagery (Novichikhin & Tutubalina, Tutubalina et al)







NASA Terrestrial Ecology Program:

Application to study shrub abundance and tundra biomass - formal agreement to collaborate with PPS Arctic (Sept 2008)

- has been funded though not officially announced yet



